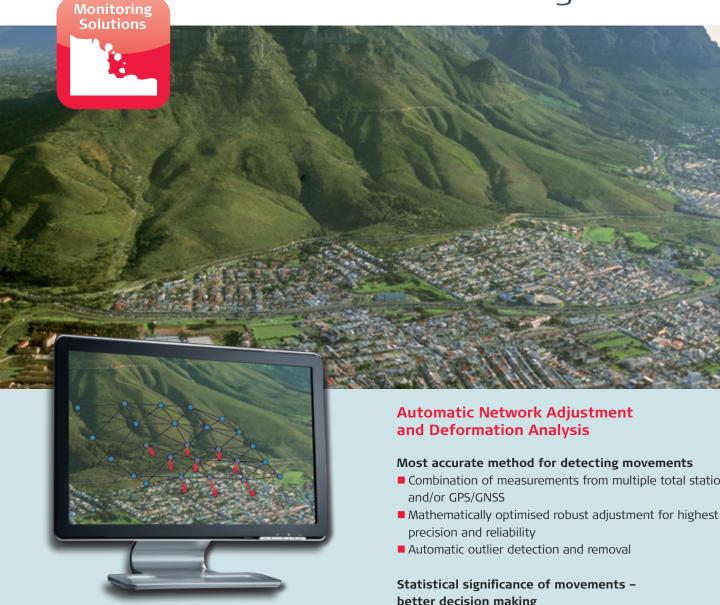


Leica GeoMoS Adjustment

Reduce risk, improve your decision making



Construction sites, tunnels, mines, dams, slopes wherever you need the most precise and reliable information on structural movement. Leica GeoMoS Adjustment allows you to make informed decisions based on statistically optimised and validated data.

- Combination of measurements from multiple total stations

better decision making

- Statistically qualify the movements is it really moving?
- Quantify the precision and reliability of the monitoring system


Detection of unstable reference points

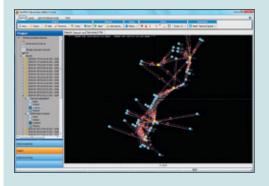
- Distinguish movement of the structure from problems in the reference frame
- Identify which reference points are stable and which are not





Leica GeoMoS Adjustment How significant are the movements of your structure?





Graphical analysis and presentation of results

Simple and clear diagrams are used to show the magnitude, precision, pattern and statistical significance of the movements. Unstable reference points and monitoring points that have significant movements are clearly identified. Easily compare the results of different epochs. Improve your decision making by upgrading your monitoring system with GeoMoS Adjustment

- Most accurate and reliable method for detecting movements
- Statistical significance of the movement allows better decision making
- Ability to detect movements in the reference points
- Integrates seamlessly into the Leica GeoMoS automatic monitoring solution
- Displays adjusted data in GeoMoS Web
- Simulate the mathematical geometry to optimise the network accuracy and reliability



Extended Analysis Services

Consultation, training and data analysis services are available from our partner

technet-rail 2010 GmbH. Technet's highly qualified engineers have over 20 years of experience in high precision deformation surveys, network adjustment and deformation analysis in a wide range of projects.

Illustrations, descriptions and technical data are not binding. All rights reserved. Printed in Switzerland. Copyright Leica Geosystems AG, Heerbrugg, Switzerland, 2014. 769481en -01.14 - galledia

